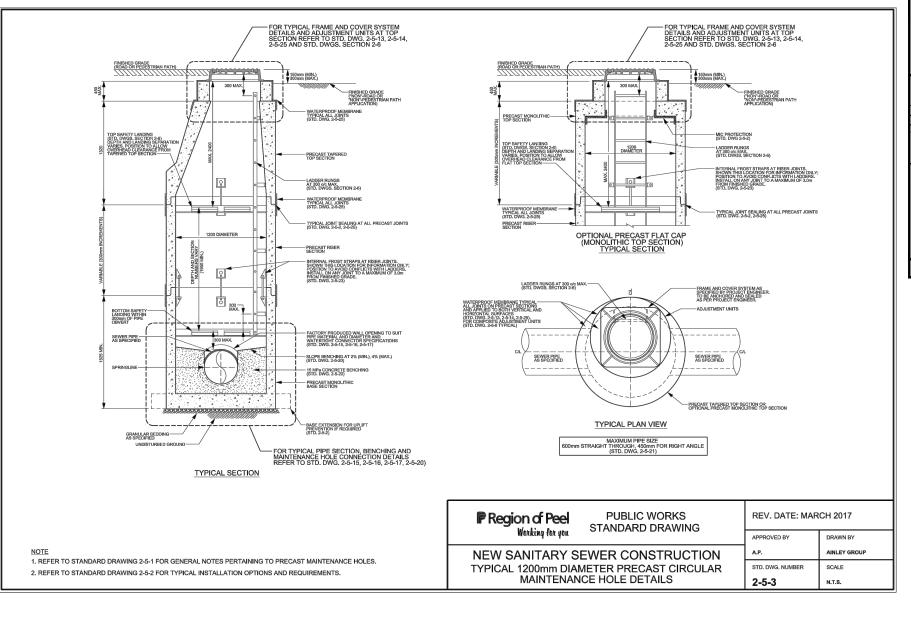



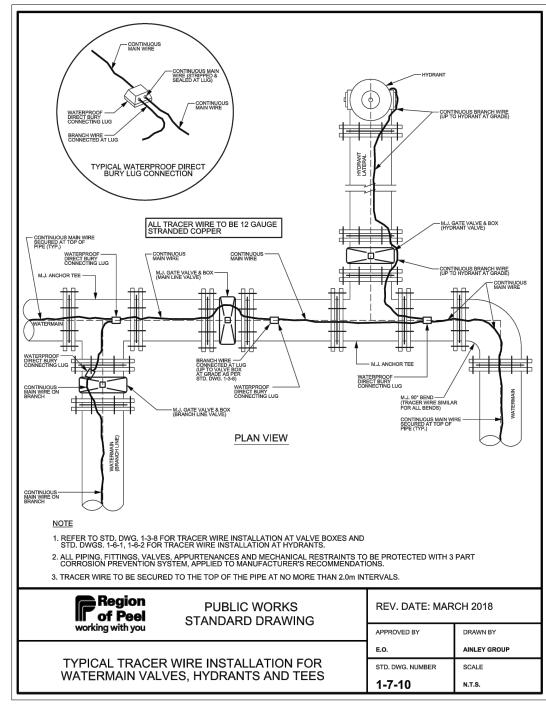
AINLEY GROUP


STD. DWG. NUMBER






BROCCOLINI



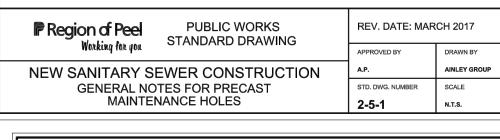


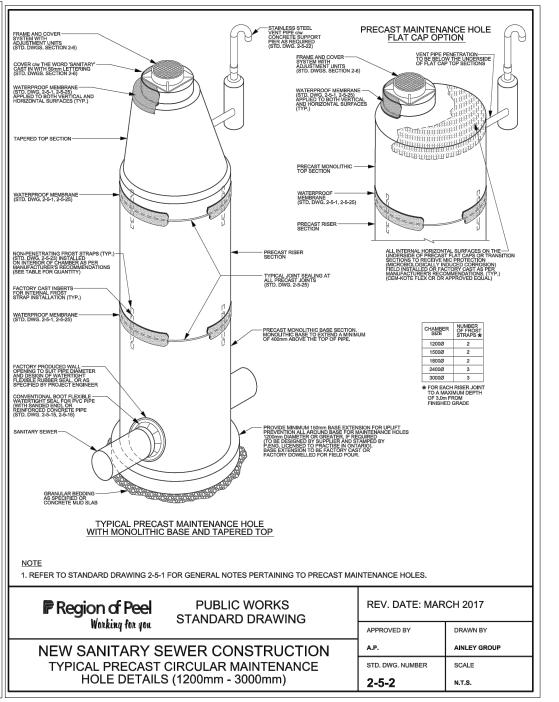


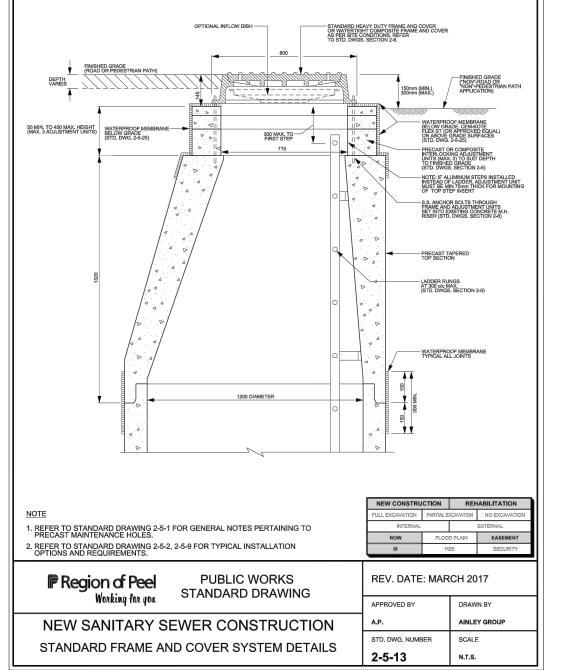



FOR D.I. OR P.V.C. PIPE

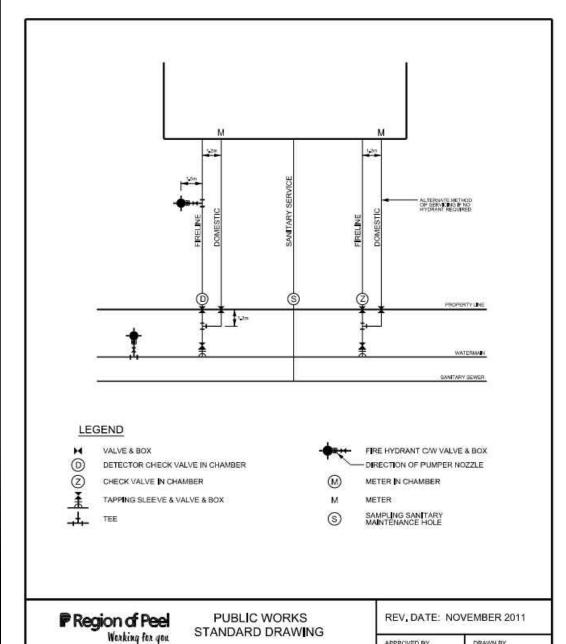










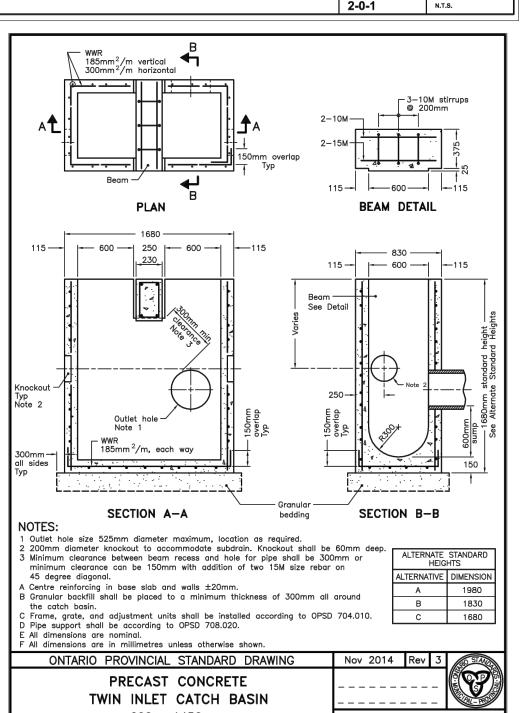


SERVICING FOR INDUSTRIAL BUILDINGS

AINLEY GROUP

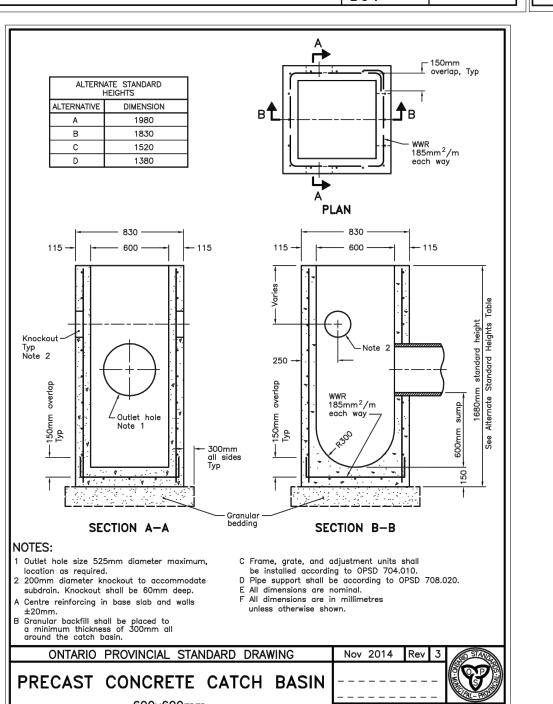
STD, DWG, NUMBER

1-8-6



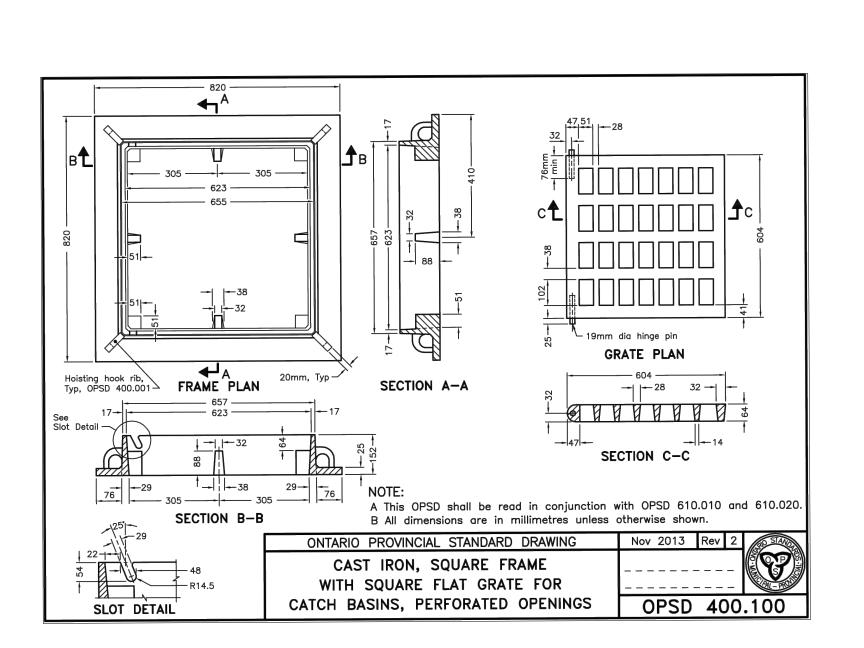
OPSD 705.020


600 x 1450mm



OPSD 705.010

600x600mm





<u>IST OF DRAWINGS</u>

TORONTO, ON. M5H 3E5

928, 1978 ADJUSTMENT (CGVD-1928:1978).

PHONE: (437) 537-5700

SG-01 - SITE GRADING PLAN

SG-02 - SITE GRADING PLAN

SS-01 - SITE SERVICING PLAN SS-02 - SITE SERVICING PLAN

PP-02 - PLAN PROFILE OF ABBOTSIDE WAY CHECKED BY: EC-01 - EROSION AND SEDIMENT CONTROL PLAN EC-02 - EROSION AND SEDIMENT CONTROL PLAN NDS DD-01 - GENERAL NOTES AND DETAILS DD-02 - GENERAL NOTES AND DETAILS PROJECT MGR: APPROVED BY: DD-03 - GENERAL NOTES AND DETAILS DD-04 - GENERAL NOTES AND DETAILS SITE PLAN INFORMATION SURVEYOR INFORMATION SHEET TITLE R-PE SURVEYING LTD. 250 UNIVERSITY AVE, SUITE 235 **DETAIL DRAWING** 43 CHRISLEA ROAD, SUITE WOODBRIDGE, ON. L4L 8A3 PHONE: (416) 635-5000 WEBSITE: www.waremalcomb.com WEBSITE: www.r-pe.ca ELEVATIONS ARE GEODETIC AND ARE REFERRED TO MTO VERTICAL BENCHMARK JUMBER 0081999991 HAVING AN ORTHOMETRIC ELEVATION OF 265.112 METRES. ELEVATIONS ARE REFERENCED TO THE CANADIAN GEODETIC VERTICAL DATUM OF SHEET NUMBER

01