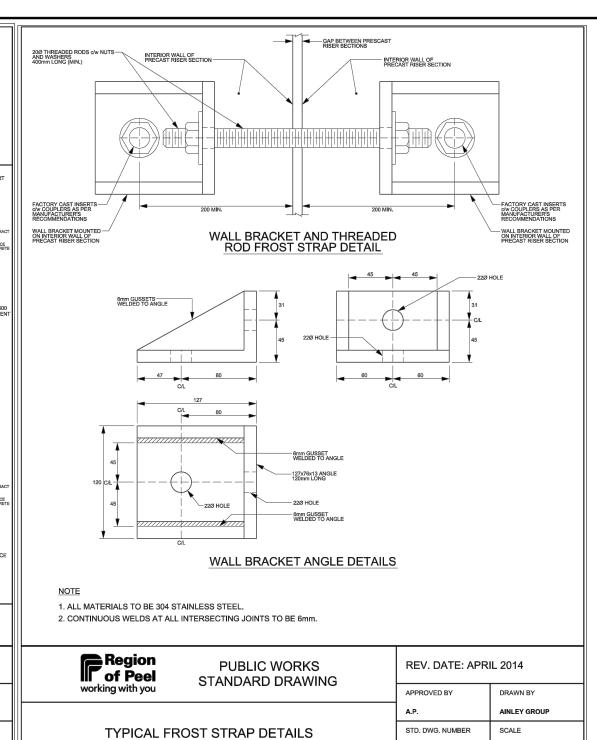


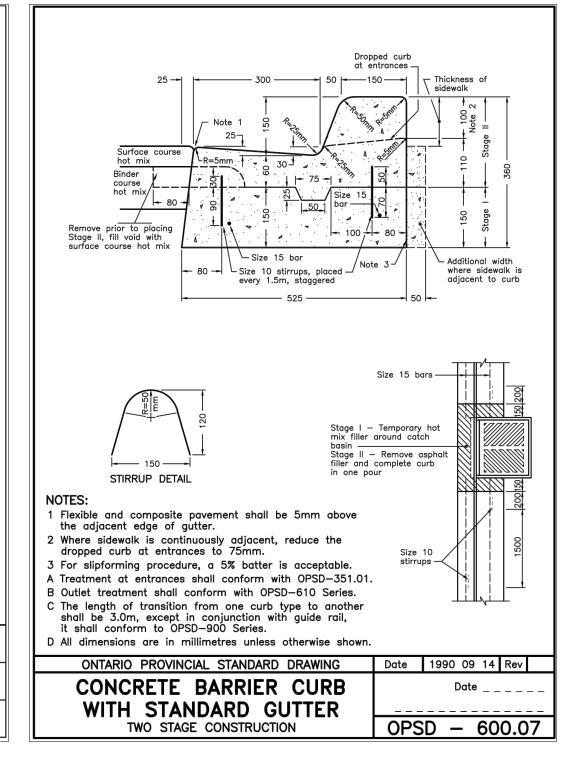
STD. DWG. NUMBER


1-2-6




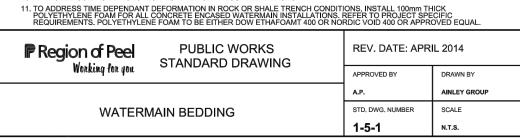
1-2-7

N.T.S.










8. MIN. TRENCH WIDTH TO BE O.D. PLUS 600mm MAX. TRENCH WIDTH TO BE O.D. PLUS 750mm, UNLESS PROJECT SPECIFIC BEDDING STATES OTHERWISE.

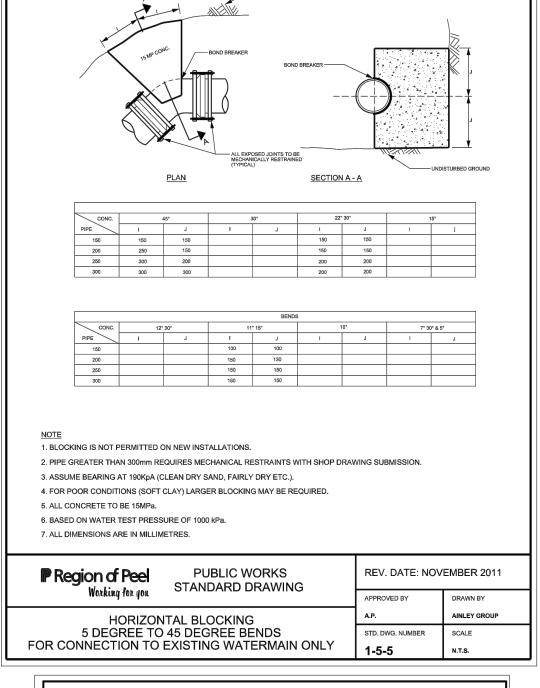
9. COVER MATERIAL, NO STONES GREATER THAN 25mm WILL BE PERMITTED.

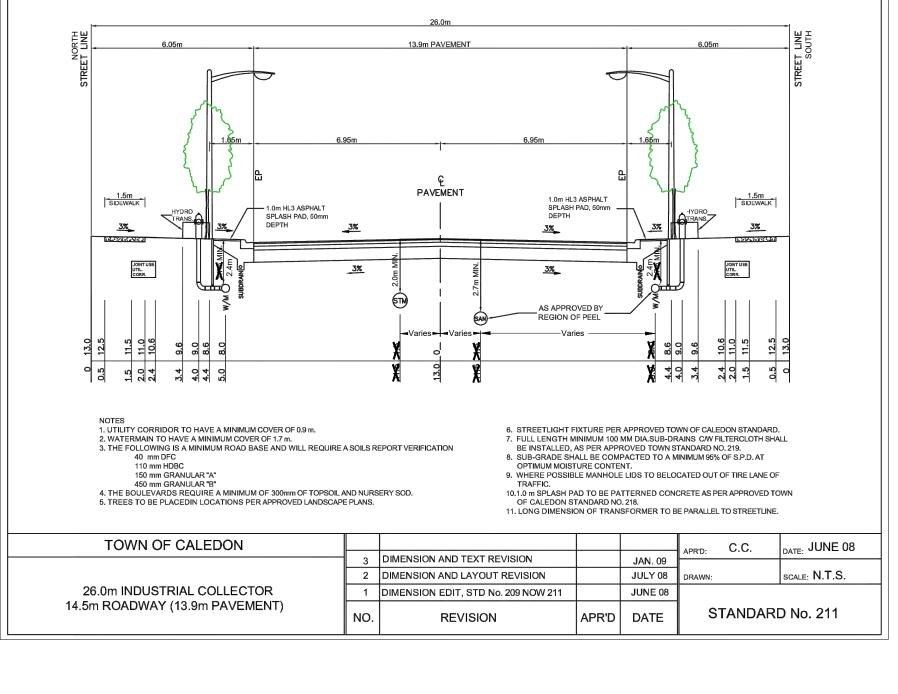
10. APPROVED SOIL AS PER GEOTECHNICAL REPORT RECOMMENDATIONS.




TYPICAL VALVE AND PIPE SUPPORT DETAILS

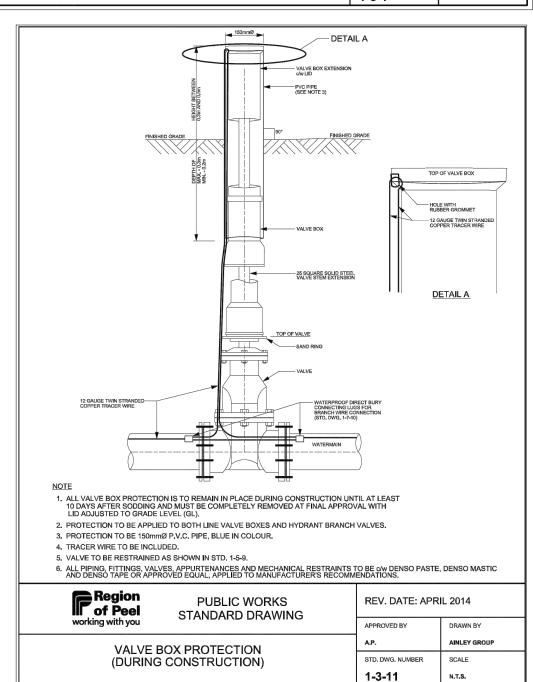
ALL EXPOSED JOINTS TO BE MECHANICALLY RESTRAINED

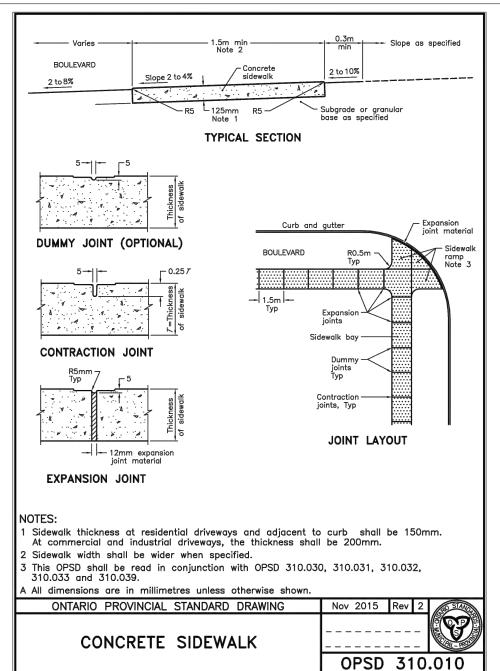


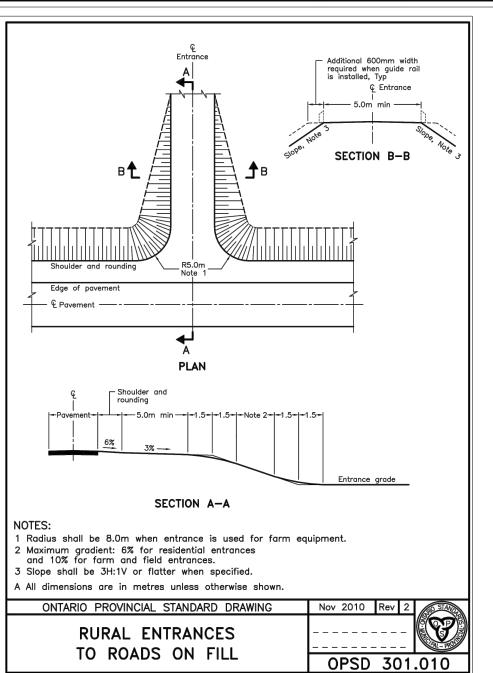


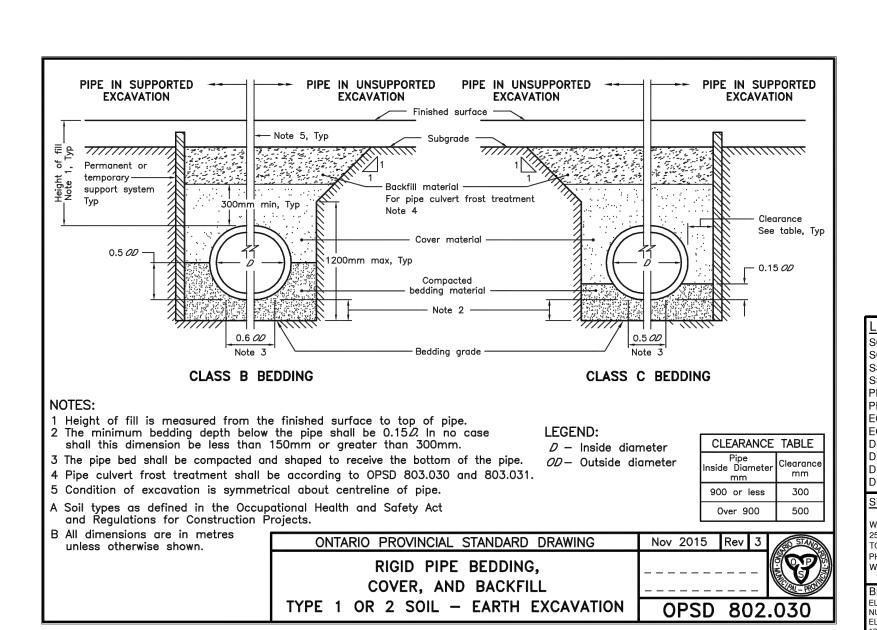


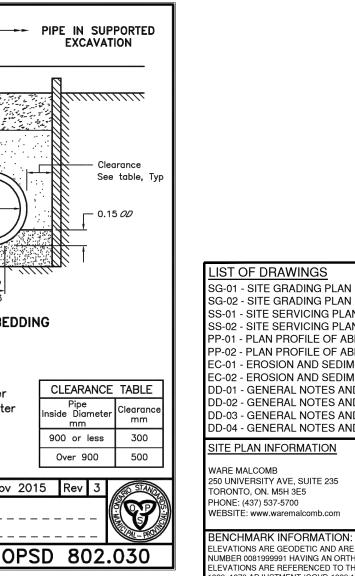
NOV 15, 2021















PROJECT

12304 HEART LAKE ROAD

CALEDON, ON. L7C 2J2	
SO IECT NO:	

SERVICING PLAN			
SERVICING PLAN SERVICING PLAN I PROFILE OF ABBOTSIDE WAY	PROJECT NO: 135636		
SION AND SEDIMENT CONTROL PLAN SION AND SEDIMENT CONTROL PLAN ERAL NOTES AND DETAILS		DRAWN BY: NDS	CHECKED BY: JJ
		PROJECT MGR: JJ	APPROVED BY: JJ
NFORMATION	SURVEYOR INFORMATION  R-PE SURVEYING LTD.	SHEET TITLE	

RSITY AVE, SUITE 235 , ON. M5H 3E5 37) 537-5700 www.waremalcomb.com	643 CHRISLEA ROAD, SUITE 7 WOODBRIDGE, ON. L4L 8A3 PHONE: (416) 635-5000 WEBSITE: www.r-pe.ca	DETAIL DRAWIN	G
S ARE GEODETIC AND ARE REFERRED TO MTO VERTICAL BENCHMARK			
081999991 HAVING AN ORTHOMETRIC ELEVATION OF 265.112 METRES.		OUEET NUMBER	100115

LEVATIONS ARE REFERENCED TO THE CANADIAN GEODETIC VERTICAL DATUM OF SHEET NUMBER ISSUE 928, 1978 ADJUSTMENT (CGVD-1928:1978).