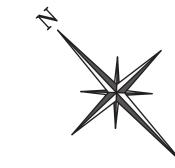
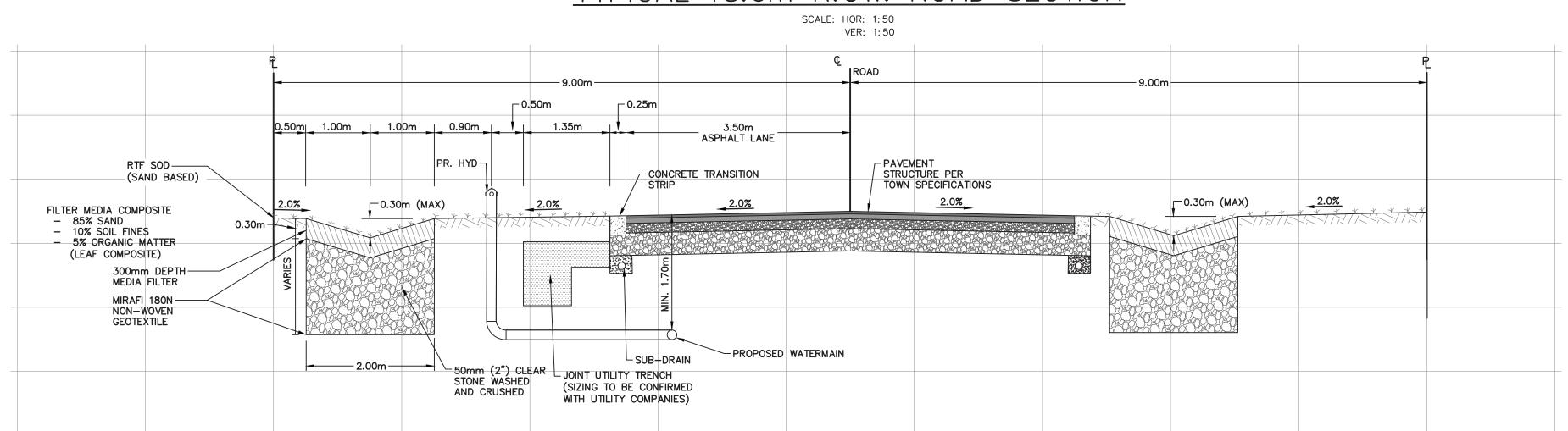
TOWN OF CALEDON PLANNING RECEIVED June 30, 2022

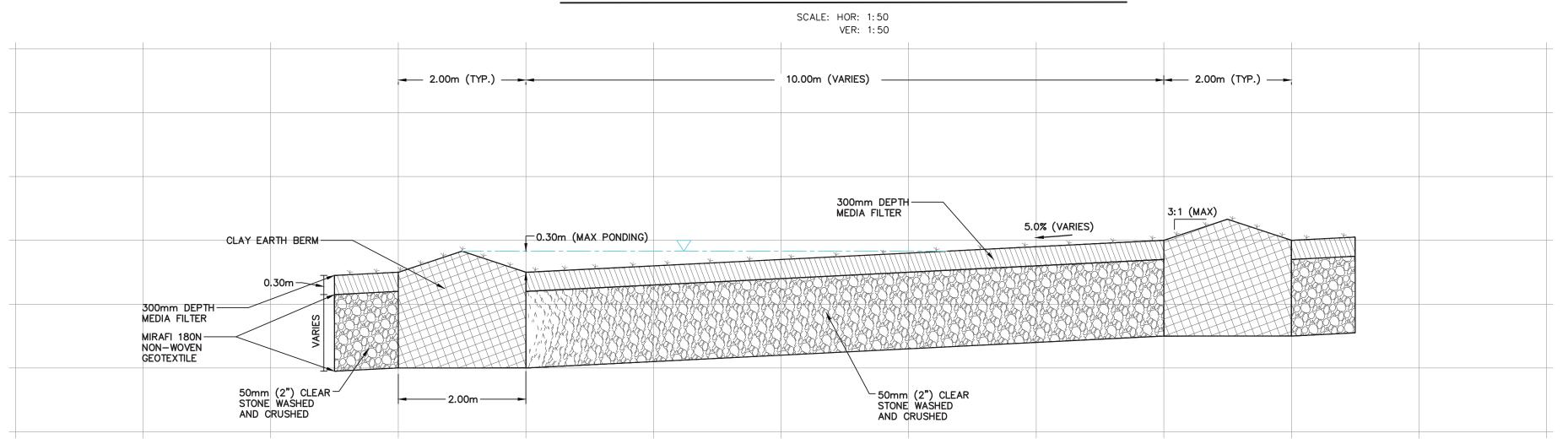




TYPICAL 18.0m R.OW. ROAD SECTION



TYPICAL ROADSIDE BIOSWALE SECTION



0	ISSUED FOR FIRST SUBMISSION (ZBA)	2022/JUNE/30
No.	ISSUE / REVISION	YYYY/MMM/DE

ELEVATION NOTE:

ELEVATIONS SHOWN HEREON ARE GEODETIC DATUM AND ARE DERIVED FROM THE MINISTRY OF NATURAL RESOURCES BENCHMARKS.

SITE BENCHMARK:

No. 00820108111 ELEVATION = 286.833m No. 00820108113 ELEVATION = 290.087

SURVEY NOTES:

THIS TOPOGRAPHIC SURVEY WAS COMPLETED BY J.D. BARNES LIMITED ON MARCH 22, 2022. REF. No: 22-30-839-00

DRAWING NOTES:

THIS DRAWING IS THE EXCLUSIVE PROPERTY OF C.F. CROZIER & ASSOCIATES INC. AND THE REPRODUCTION OF ANY PART OF IT WITHOUT PRIOR WRITTEN CONSENT OF THIS OFFICE IS STRICTLY PROHIBITED.

THE CONTRACTOR SHALL VERIFY ALL DIMENSIONS, LEVELS, AND DATUMS ON SITE AND REPORT ANY DISCREPANCIES OR OMISSIONS TO THIS OFFICE PRIOR TO CONSTRUCTION.

THIS DRAWING IS TO BE READ AND UNDERSTOOD IN CONJUNCTION WITH ALL OTHER PLANS AND DOCUMENTS APPLICABLE TO THIS PROJECT. DO NOT SCALE THIS DRAWING.

ALL EXISTING UNDERGROUND UTILITIES TO BE VERIFIED IN THE FIELD BY THE CONTRACTOR PRIOR TO CONSTRUCTION.

10249 HUNSDEN SIDEROAD TOWN OF CALEDON

SECTIONS AND DETAILS

CROZIER CONSULTING ENGINEE

2800 HIGH POINT DRIVE
SUITE 100
MILTON, ON L9T 6P4
905-875-0026 T
905-875-4915 F
www.cfcrozier.ca

M.I.M. Design P.S. Project No. 952—6305
S.C. Check T.E. Scale AS SHOWN Dwg. C 103

NOT FOR CONSTRUCTION

PRELIMINARY

