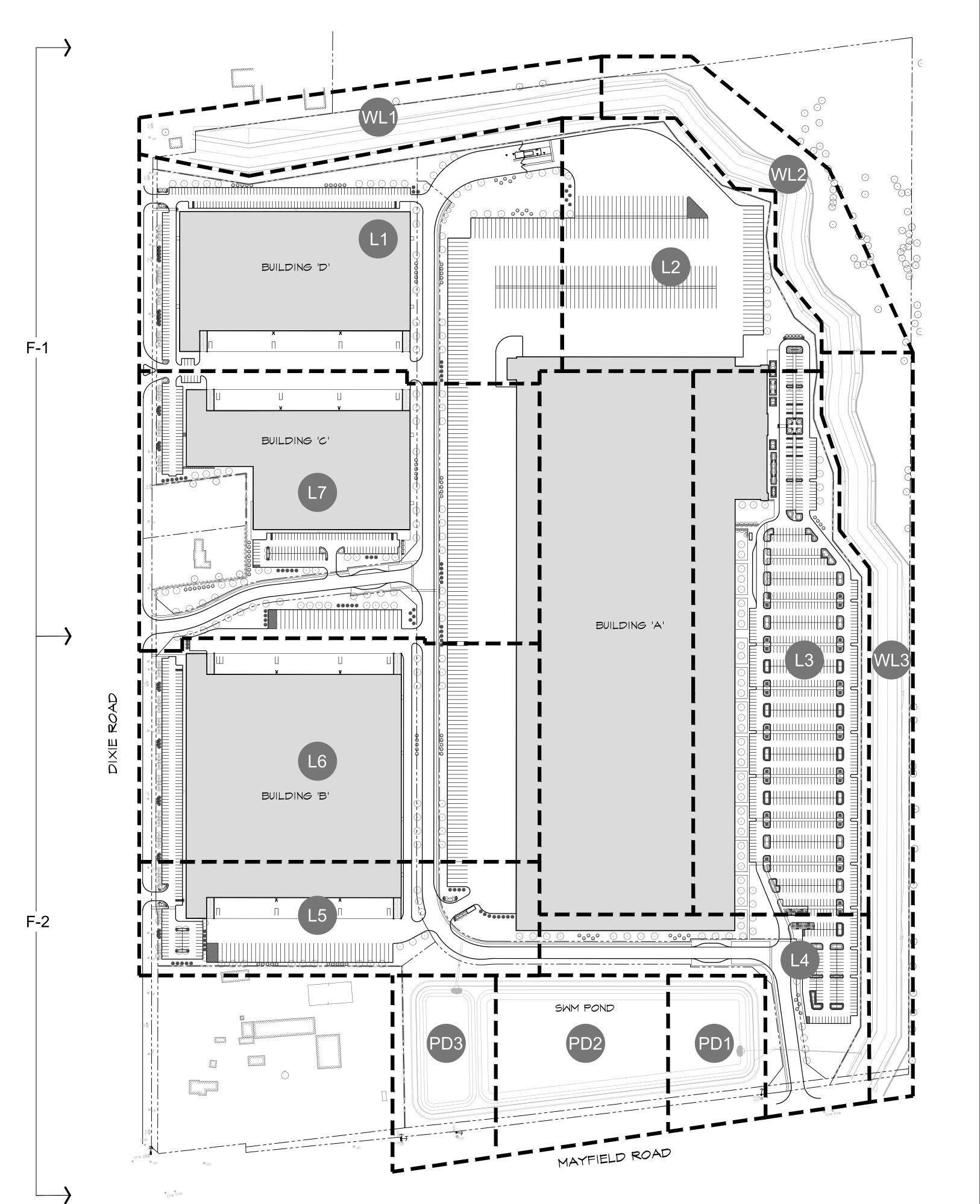
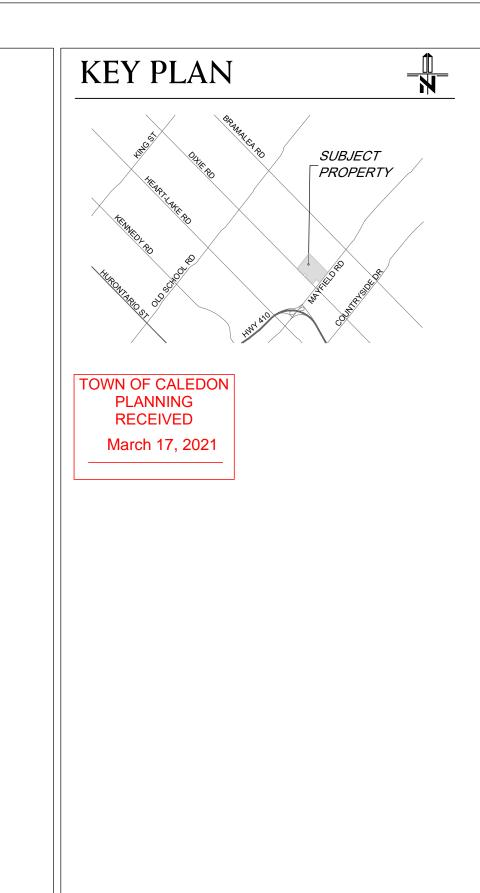
## PROPOSED INDUSTRIAL DEVELOPMENT

12035 DIXIE ROAD, CALEDON, ONTARIO

## LIST OF DRAWINGS

MP-1 OVERALL LANDSCAPE PLAN LANDSCAPE ENLARGEMENT PLAN LANDSCAPE ENLARGEMENT PLAN FENCING PLAN **FENCING PLAN** LANDSCAPE DETAILS LANDSCAPE DETAILS WL-1 REALIGNED CREEK LANDSCAPE PLAN WL-2 REALIGNED CREEK LANDSCAPE PLAN WL-3 REALIGNED CREEK LANDSCAPE PLAN WD-1 REALIGNED CREEK LANDSCAPE DETAILS WD-2 REALIGNED CREEK SPECIFICATIONS AND PLANT LIST PD-1 SWM POND LANDSCAPE PLAN PD-2 SWM POND LANDSCAPE PLAN SWM POND LANDSCAPE PLAN PD-4 LANDSCAPE DETAILS PD-5 MASTER PLANT LIST AND SPECIFICATIONS






V1 MAR 11 2021 ISSUED FOR FIRST SUBMISSION

no. date version to be checked and verified at the site and any discrepancies must be reported to and clarified by the landscape architect before commencing work. All drawings, specifications, details, digital

information, etc., prepared by the landscape architect are instruments of service and as such are his property and must be returned at his request.

BASE INFORMATION OBTAINED ELECTRONICALLY FROM BALDASSARRA ARCHITECTS INC. (TEL.905-660-0722)





12035 DIXIE ROAD CALEDON, ONTARIO

TRIBAL PARTNERS CANADA INC.

drawin

## OVERALL LANDSCAPE PLAN

\*NOTED SCALE IS APPLICABLE ONLY WHEN PRINTED ON ARCH D (24"x36") SIZE SHEET

sheet no.



MP-1